

Capital Region PRISM Treatment Report

Site Information

Date: 9.14.2020 Site Name & Address: Daniels Rd. State Forest Property Owner: State Coordinates 43.104939°N, 73.794805°W Project Leader: Kristopher Williams, Nicole Campbell Email: <u>kbw44@cornell.edu</u> iMapInvasives User ID: 9274

Team Members: Lauren Mercier

Project Information

(Copy this section and fill out for each species)

Target Species: Japanese Stiltgrass (*Microstegium vimineum*) First year of treatment? No – 2nd Size of infestation: ~6.5 acres linear infestation Treatment Method (please be specific):

• Manual removal of stiltgrass, pulling the plants up especially in areas where native plants are dominant to avoid non-target species removal. Weed whacking of dense stiltgrass patches along road to suppress infestation for potential hand-pulling next year.

% Completed: 90 Amount removed (# bags, # plants, # mature, # seedlings): Time spent on removal: 3 hours Is follow-up needed? Yes Were treatments uploaded to iMapInvasives? Yes



Department of Environmental Conservation







Department of Environmental Conservation



Cornell Cooperative Extension Saratoga County 50 West High St. Ballston Spa, NY 12020 (518)885-8995





Department of Environmental Conservation



Cornell Cooperative Extension Saratoga County 50 West High St. Ballston Spa, NY 12020 (518)885-8995






Department of Environmental Conservation




Cornell Cooperative Extension Saratoga County 50 West High St. Ballston Spa, NY 12020 (518)885-8995



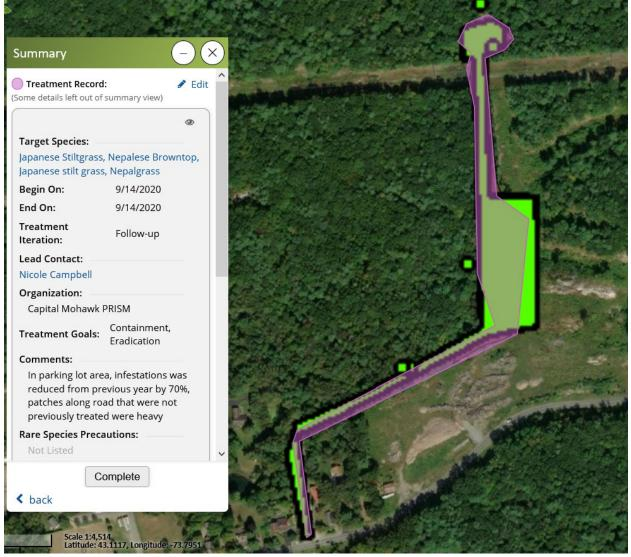


Cornell Cooperative Extension Saratoga County 50 West High St. Ballston Spa, NY 12020 (518)885-8995





Cornell Cooperative Extension Saratoga County 50 West High St. Ballston Spa, NY 12020 (518)885-8995



Photos and maps of the project:



Department of Environmental Conservation